ATTENDANCE BOUNDARY DEVELOPMENT FOR SHADOWLAWN ELEMENTARY SCHOOL AND OAKLEAF VILLAGE ELEMENTARY

AND ATTENDANCE BOUNDARY REVISIONS
TO OAKLEAF SCHOOL,
ARGYLE ELEMENTARY,
LAKE ASBURY ELEMENTARY,
MIDDLEBURG ELEMENTARY,
CHARLES E. BENNETT ELEMENTARY,
RIDEOUT ELEMENTARY AND
THUNDERBOLT ELEMENTARY



January 17, 2008

Superintendent of Schools David L. Owens

TABLE OF CONTENTS FOR SHADOWLAWN ELEMENTARY SCHOOL AND OAKLEAF VILLAGE ELEMENTARY AND EXISTING AFFECTED SCHOOLS

		PAGE #
I.	REDISTRICTING PROCESS	1
II.	TIMELINE FOR REDISTRICTING	2
III.	CONSIDERATIONS / CRITERIA FOR REDISTRICTING	3
IV.	SCHOOL PROJECTIONS	4-5
V.	POPULATION REGION MAPS	6-11
VI.	EXISTING ATTENDANCE BOUNDARY MAPS (AES, OLS, LAE, MBE, CEB, ROE, TBE)	12-14
VII.	PROPOSED ATTENDANCE BOUNDARY MAPS (SLE, LAE) (OVE, OLS, AES) (CEB, ROE, TBE) (MBE)	15-18
VIII.	RECOMMENDED ATTENDANCE BOUNDARY DESCRIPTIONS	3 19-34
IX.	ADVERTISEMENTS	35-39

REDISTRICTING PROCESS

- **STEP 1:** Staff analyzes existing attendance boundaries. This analysis is to include, but not necessarily limited to, the following criteria: Historic enrollment trends, projected enrollment trends, school size and capacity, specific area population demographics, proximity, neighborhood concept, school bus transportation, walking distance, safety, stability and equity of distribution.
- **STEP 2:** From data developed in the Step 1 analysis, options are to be developed. These options are to be unranked and are to represent the best alternatives in meeting the criteria of Step 1.
- **STEP 3:** A meeting is scheduled to include the Assistant Superintendent of Support Services, Director of Facility Planning and Construction, the Coordinator of Planning and Intergovernmental Relations, the Director of Transportation, the appropriate Director of Elementary or Secondary Education, the Director of Exceptional Education (as necessary) and each affected School Principal. The purpose of the meeting is to rank the alternatives.
- **STEP 4:** The Assistant Superintendent of Support Services will agenda the ranked redistricting alternatives during a Superintendent's staff meeting for general staff questions and discussions. The purpose is to encourage staff input to the Superintendent in order for the Superintendent to formulate his/her recommendation. Once the Superintendent's recommendation is formulated, the recommendation will be posted in each affected school. The Coordinator of Planning and Intergovernmental Relations will correspond with each affected school's School Advisory Committee for input, identification of timelines and process.
- **STEP 5:** The Superintendent presents his/her recommendation to the School Board at an advertised School Board meeting. The Superintendent will request authorization to advertise the recommended school attendance boundaries in a local newspaper of general circulation. The advertisement will be for three (3) consecutive weeks. The recommendation will continue to be posted in each affected school and placed in the school newsletter if at all possible. The public will be allowed to address the recommendation if requested.
- **STEP 6:** The Superintendent, after having advertised his/her recommendation, and after due consideration of additional input from staff and/or citizens, will agenda at the next School Board meeting approval of the original recommendation or revised recommendation for school attendance boundaries. A Public Hearing will be conducted by the School Board to seek public input at the meeting. Upon concluding the Public Hearing, the Superintendent's recommendation will be opened for discussion by the Board and ultimately acted upon either as the Superintendent's original or revised recommendation, as revised by the Board or tabled to a time certain for additional time of consideration.
- **STEP 7:** Upon the School Board acting upon a new or revised school attendance boundary, the District's Facility Planning and Construction Department will update and post new or revised attendance boundary descriptions and maps, communicate same to each affected school, communicate same to the Board of Realtors and to any large development within the attendance boundary being affected.

Timeline

Redistricting

OakLeaf Village Elementary and Shadowlawn Elementary and Existing Affected Schools

Date	Action Item
September 2007	Background data developed
September 2007	Options developed
October 2007	Staff & Principals review options
December 2007	Present to School Board & authorization to advertise
January 2008	School Board Public Hearing to approve
February 2008	Attendance Boundary map updates

CONSIDERATIONS/CRITERIA FOR REDISTRICTING

- SAFETY
- ANALYSIS OF EXISTING ATTENDANCE BOUNDARIES
- SCHOOL CAPACITY AND LEVEL OF SERVICE
- GEOGRAPHIC AREA CHARACTERISTICS (MATURE VS. GROWING)
- PROJECTED ENROLLMENT TRENDS
- SCHOOL BOARD FACILITY LIST
- SHORT RANGE AND LONG RANGE ENROLLMENT FORECASTS
- NEIGHBORHOOD CONCEPT
- PROXIMITY FOR STUDENT ATTENDANCE (IF NOT NEIGHBORHOOD, THEN AS CLOSE AS POSSIBLE)
- MINIMUM SIZE OF SCHOOL
- BALANCED STUDENT DISTRIBUTION
- TRANSPORTATION
 - WALKING DISTANCE/PATHS
 - PARENT/STUDENT PERSONAL TRANSPORTATION
 - SCHOOL BUS TRANSPORTATION

SCHOOL PROJECTIONS

AES 4% g	rowth				
	08/09	<u>09/10</u>	<u>10/11</u>	<u>11/12</u>	<u>12/13</u>
PK	20	21	22	22	23
K	110	114	119	124	129
1	105	109	114	118	123
2	112	116	121	126	131
3	130	135	141	146	152
4	144	150	156	162	168
5	131	136	142	147	153
6	<u>99</u>	<u>103</u>	<u>107</u>	<u>111</u>	<u>116</u>
	851	885	920	957	996
OLS 5% g	rowth				
OL3 3 /6 9		00/40	10/11	11/10	10/10
PK	<u>08/09</u> 20	<u>09/10</u> 21	<u>10/11</u> 22	<u>11/12</u> 23	<u>12/13</u> 24
K	110	116	121	127	134
1	70	74	77	81	85
2	87	91	96	101	106
3	81	85	89	94	98
4	78	82	86	90	95
5	72	76	79	83	88
6	281	295	310	325	342
7	364	382	401	421	442
8	<u>353</u>	<u>371</u>	<u>389</u>	<u>409</u>	<u>429</u>
	1,516	1,048	1,100	1,155	1,213
OVE 20/ a	vroveth				
OVE 2% g		00/40	40/44	44/40	40/40
DIZ	<u>08/09</u>	<u>09/10</u>	<u>10/11</u>	<u>11/12</u>	<u>12/13</u>
PK	20 110	20 112	21 114	21 117	22 110
K 1	110 143	112 146	114 149	117 152	119 155
2	156	159	162	166	169
3	134	137	139	142	145
4	161	164	168	171	174
-T	150	450	150	100	400

<u>159</u>

912

<u>162</u>

931

<u>166</u>

949

5

<u>153</u> 877

<u>156</u>

895

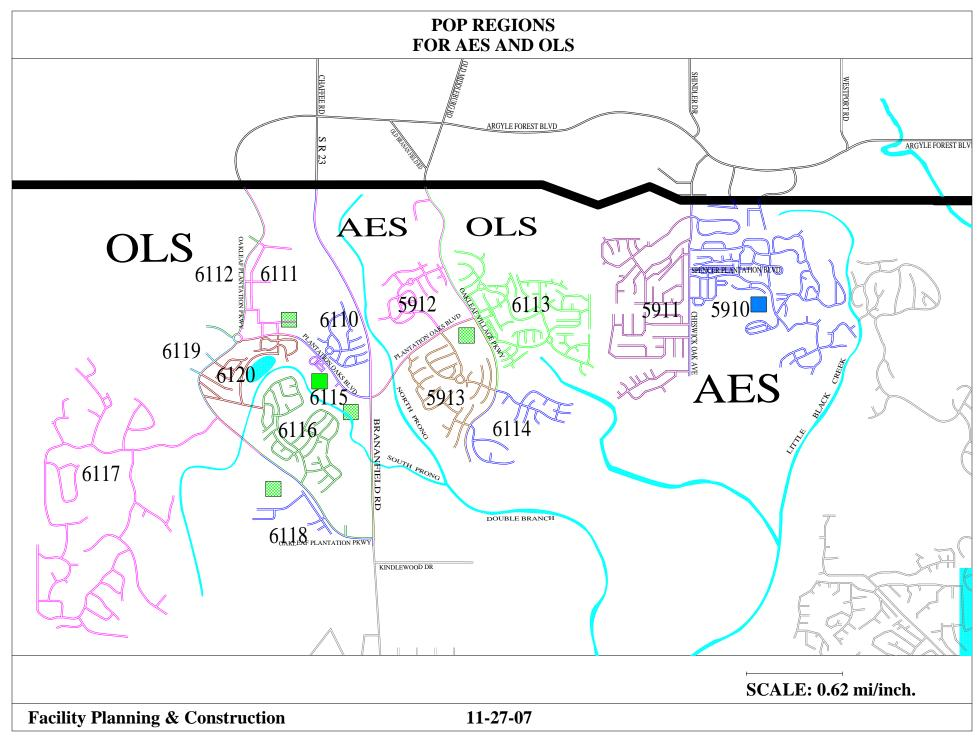
SCHOOL PROJECTIONS

LAE 5% growth

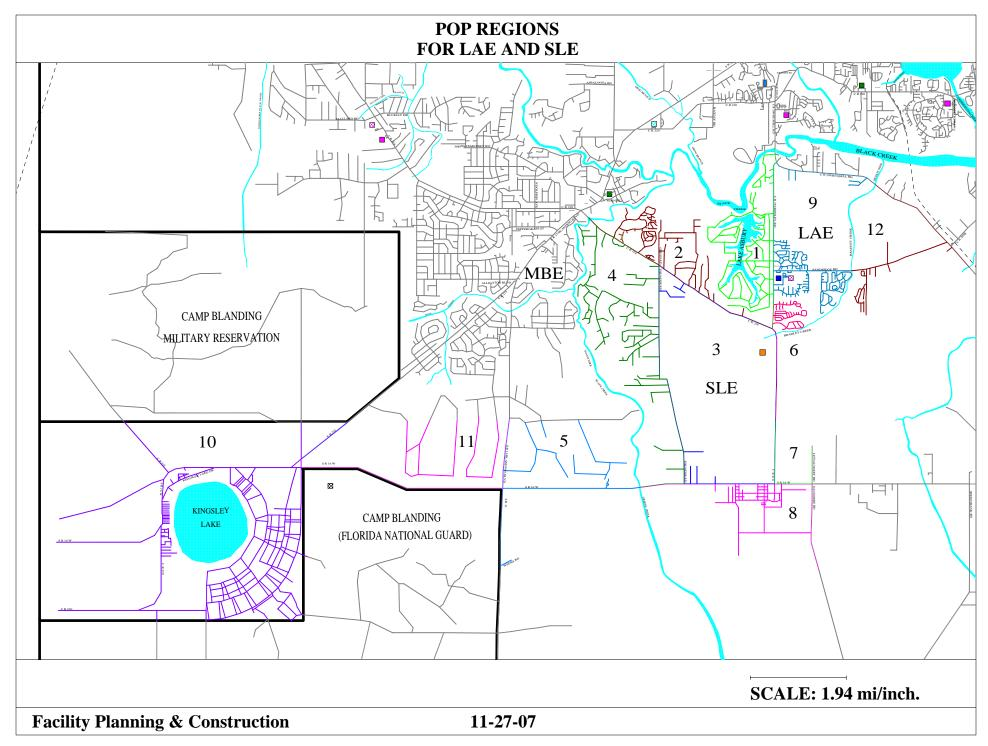
	<u>08/09</u>	<u>09/10</u>	<u>10/11</u>	<u>11/12</u>	<u>12/13</u>
PK	18	19	20	21	22
K	119	125	131	138	145
1	123	129	136	142	150
2	129	135	142	149	157
3	132	139	146	153	160
4	140	147	154	162	170
5	133	140	147	154	162
6	<u>150</u>	<u>158</u>	<u>165</u>	<u>174</u>	<u>182</u>
	944	991	1041	1093	1147

SLE 2% growth

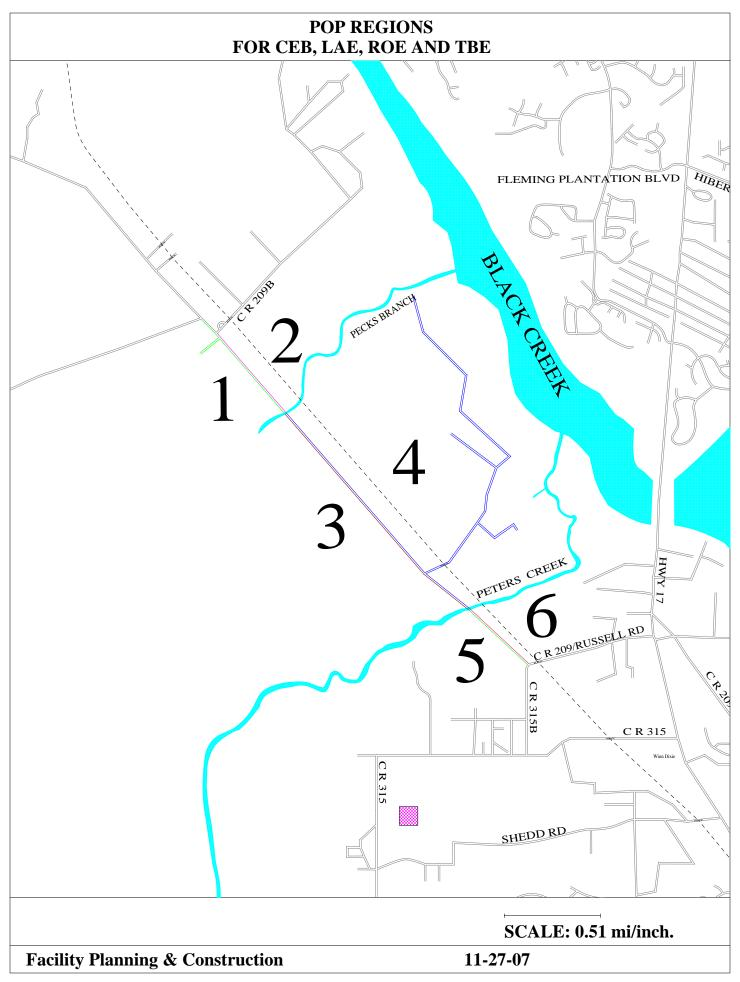
	08/09	<u>09/10</u>	<u>10/11</u>	<u>11/12</u>	<u>12/13</u>
PK	13	13	14	14	14
K	89	91	93	94	96
1	93	95	97	99	101
2	98	100	102	104	106
3	100	102	104	106	108
4	105	107	109	111	114
5	101	103	105	107	109
6	<u>113</u>	<u>115</u>	<u>118</u>	<u>120</u>	<u>122</u>
	712	726	741	756	771



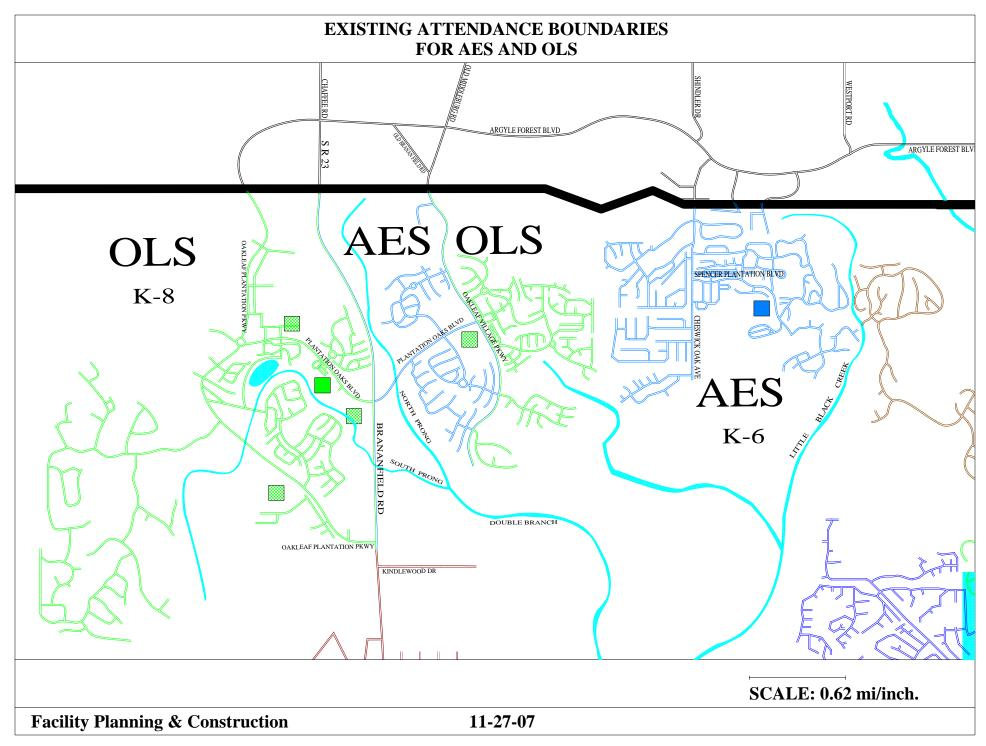
	Pop	School	PK	KG	01	02	03	04	05	06	TOTAL	
1	5910	ARGYLE ELEM	12	55	59	68	86	72	51	70	473	
2	5911	ARGYLE ELEM	10	50	53	62	58	59	48	68	408	
3	5912	ARGYLE ELEM	12	30	31	29	30	28	19	18	197	
4	5913	ARGYLE ELEM	3	26	37	23	37	21	26	18	191	
5	6110	OAKLEAF SCHOOL	3	8	8	16	9	8	17	18	87	
6	6111	OAKLEAF SCHOOL	0	2	3	1	1	0	0	2	9	
7	6112	OAKLEAF SCHOOL	0	0	0	0	0	0	0	0	0	
8	6113	OAKLEAF SCHOOL	15	69	72	69	73	77	78	86	539	
9	6114	OAKLEAF SCHOOL	3	18	16	13	21	27	26	25	149	
10	6115	OAKLEAF SCHOOL	0	0	0	0	0	0	0	0	0	
11	6116	OAKLEAF SCHOOL	2	32	39	31	39	31	34	35	243	
12	6117	OAKLEAF SCHOOL	1	7	17	19	20	17	16	7	104	
13	6118	OAKLEAF SCHOOL	0	0	1	1	0	0	1	3	6	
14	6119	OAKLEAF SCHOOL	0	Ō	0	0	Ō	Ö	0	0	0	
15	6120	OAKLEAF SCHOOL	2	21	19	13	9	16	12	14	106	

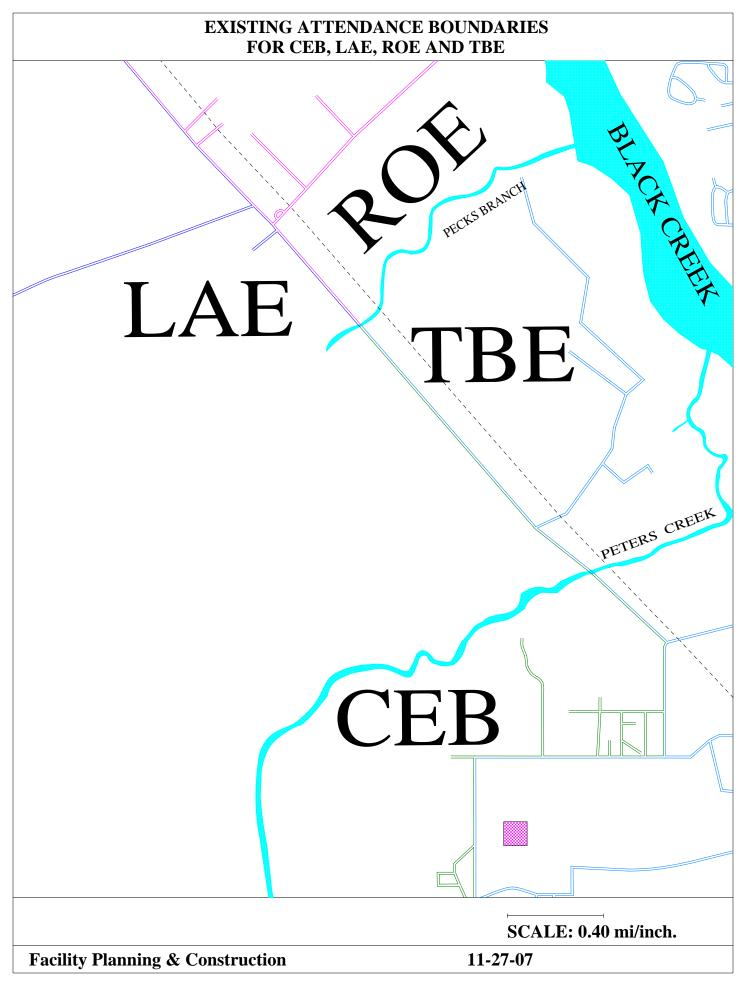


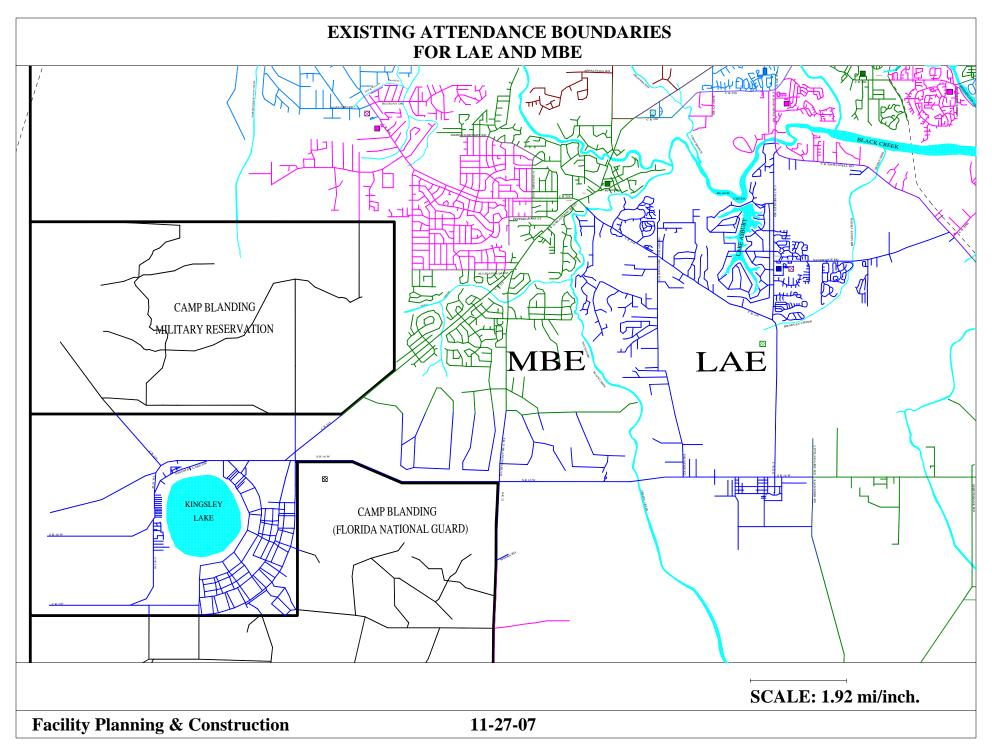
	Pop	School	PK	KG	01	02	03	04	05	06	TOTAL	
1	1	LAKE ASBURY ELEM	0	3	20	28	21	34	22	28	156	
2	2	SHADOWLAWN ELEM	0	7	29	32	29	33	33	27	190	
3	3	SHADOWLAWN ELEM	0	0	6	9	8	5	7	7	42	
4	4	SHADOWLAWN ELEM	0	0	22	21	25	22	23	20	133	
5	5	MIDDLEBURG ELEM	0	0	0	0	1	0	0	0	1	
6	6	LAKE ASBURY ELEM	0	12	21	30	39	27	30	33	192	
7	7	LAKE ASBURY ELEM	0	0	0	0	0	0	0	0	0	
8	8	SHADOWLAWN ELEM	0	0	2	1	2	3	1	2	11	
9	9	LAKE ASBURY ELEM	0	14	84	95	97	88	92	89	559	
10	10	MIDDLEBURG ELEM	0	0	1	0	1	0	2	1	5	
11	11	MIDDLEBURG ELEM	0	0	0	0	0	0	0	0	0	
12	12	RIDEOUT ELEM	Ö	Ö	1	1	1	1	1	3	8	

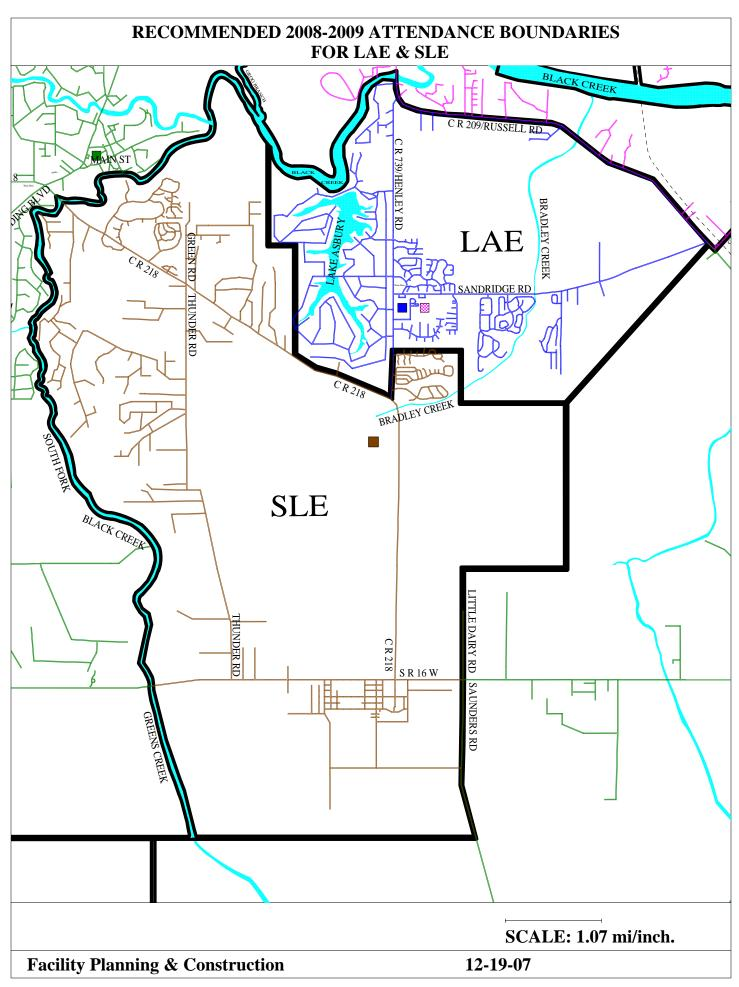


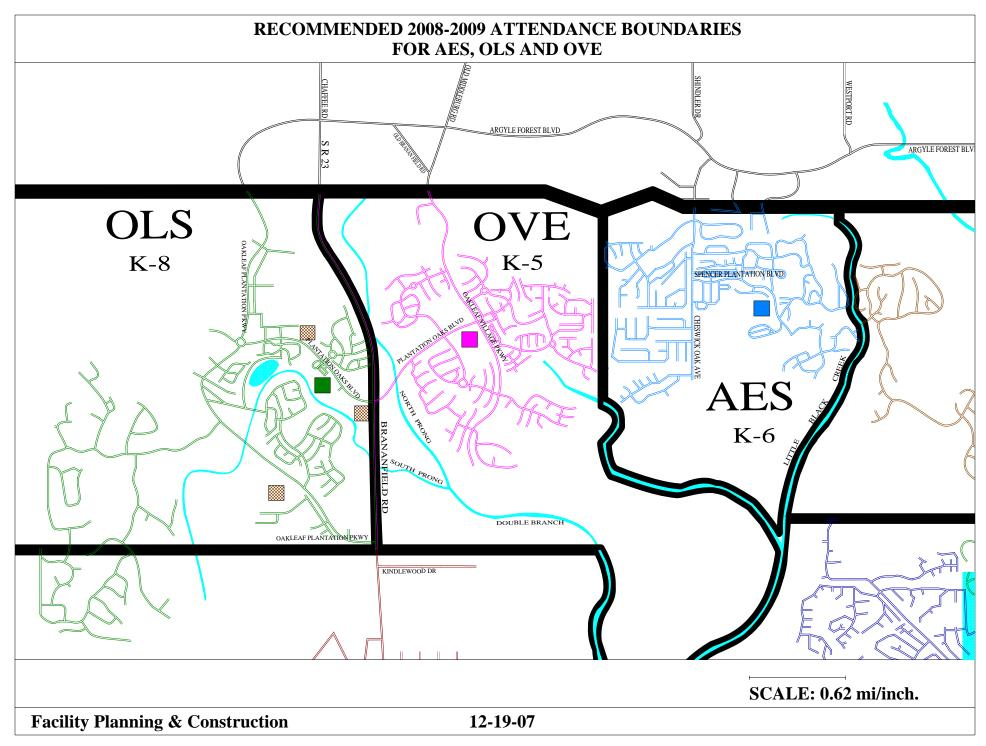
	Pop	School	PK	KG	01	02	03	04	05	06	TOTAL	
1	1	LAKE ASBURY ELEM	0	0	0	1	0	0	0	0	1	
2	2	RIDEOUT ELEM	Ö	Ö	Ö	1	1	Ö	Ö	Ö	2	
3	3	C E BENNETT ELEM	0	1	0	0	1	0	1	0	3	
4	4	THUNDERBOLT ELEM	0	1	3	3	1	2	1	2	13	
5	5	C E BENNETT ELEM	0	0	0	0	0	0	1	0	1	
6	6	THUNDERBOLT ELEM	0	0	0	0	0	0	0	0	0	

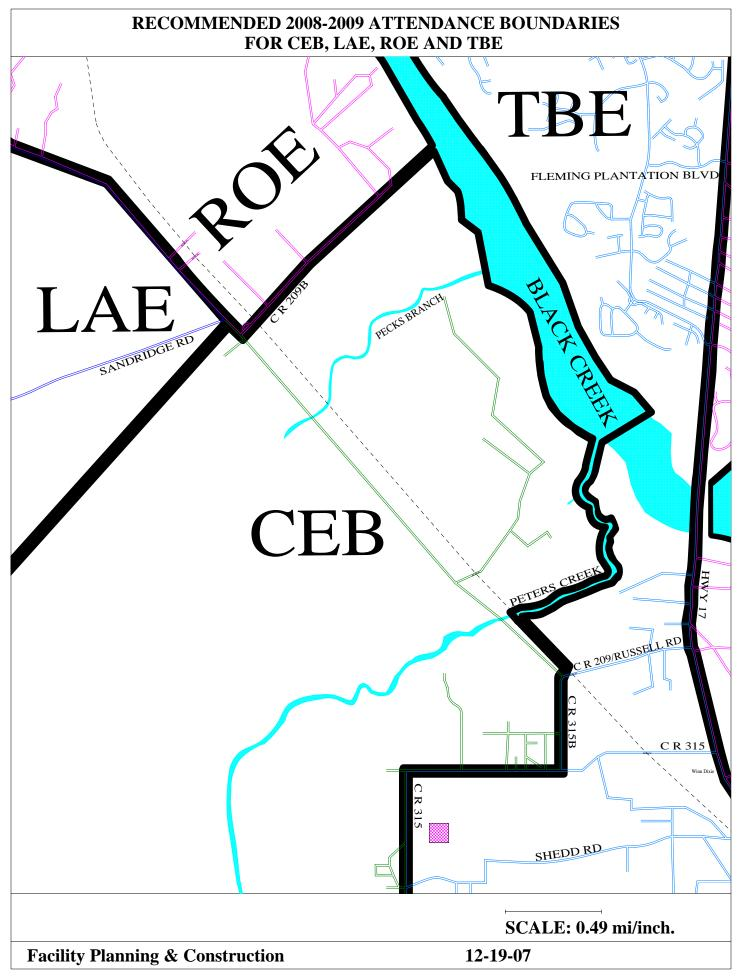


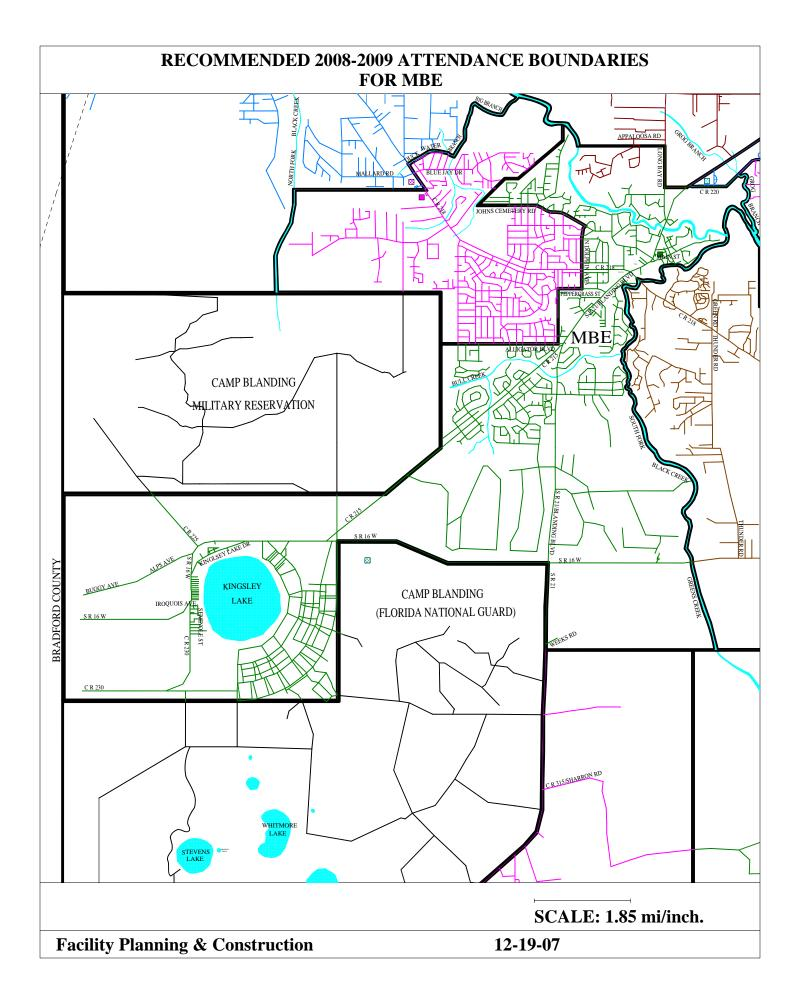












OAKLEAF VILLAGE ELEMENTARY (W)

(K-5 GRADE STRUCTURE)

ATTENDANCE ZONE AS FOLLOWS:

Begin at the center line of Branan Field Road and northern boundary of Clay County

tracking east along the northern Clay County Boundary to the eastern boundary of Section

33, Township 3 South, Range 25 East; thence southerly along the section line to the center

line of Double Branch Creek; thence east along the center line of Double Branch Creek to

the centerline of Little Black Creek; thence southerly along the center line of Little Black

Creek to the center line of the North Prong Double Branch Creek; thence northwesterly

along the center line of the North Prong Double Branch Creek to the intersection with the

South Prong Double Branch Creek; thence northwesterly to the center line of Branan Field

Road; thence northerly along the center line of Branan Field Road to the northern

boundary of Clay County to the point of beginning.

THIS ATTENDANCE ZONE WAS APPROVED BY THE CLAY COUNTY SCHOOL

BOARD ON:

ORIGINAL APPROVAL -

At Bndry, OVE 9,21,07.doc

19

SHADOWLAWN ELEMENTARY (X)

(K-5 GRADE STRUCTURE)

ATTENDANCE ZONE AS FOLLOWS:

Begin at the northwest corner of Section 6, Township 5 South, Range 25 East; proceed north along the centerline of Black Creek to the intersection of Black Creek and the South Fork Black Creek; thence continuing along the center line of South Fork Black Creek to the intersection with Greens Creek; thence south along the center line of Greens Creek to the intersection with the north boundary of Section 30, Township 6 South, Range 25 East; thence east along the section line to the intersection of Saunders Road; thence north along the center line of Saunders Road to the center line of State Road 16; thence continue north along the center line of Little Dairy Road to the north section line of Section 3, Township 6 South, Range 25 East; thence east along the section line to the northeast corner of Section 3, Township 6 South, Range 25 East; thence north on the section line to the northeast corner of Section 34, Township 5 South, Range 25 East; thence west along the section line to the southeast corner of Section 28, Township 5 South, Range 25 East; thence northerly along the section line to a point north of Citation Drive (this line being a line that separates Meadow Lake and Asbury Downs Subdivisions) being in Section 28, Township 5 South, Range 25 East; thence west to a point in the center line of County Road 739 (Henley Road); thence south along the center line of County Road 739 (Henley Road) to a point that is 200' north of County Road 218; thence east along a line that parallels County Road 218 being 200' north of County Road 218 to a point just east of Audrianne Lane; thence north to the northern boundary of Section 20, Township 5 South, Range 25 East, thence west along the north section line of Section 20, Township 5 South, Range 25 East to the western section line of Section 20, Township 5 South, Range 25 East; thence north to the intersection with Black Creek in Section 6, Township 5 South, Range 25 East, the point of beginning.

THIS ATTENDANCE ZONE WAS APPROVED BY THE CLAY COUNTY SCHOOL BOARD ON:

ORIGINAL APPROVAL -

At Bndry SLE 9,21,07.doc

OAKLEAF SCHOOL

(PK-6 GRADE STRUCTURE)

ATTENDANCE ZONE AS FOLLOWS:

PART A: (PK-6 grade structure) Beginning at the intersection of the center line of Yellow Water Creek and the northern Boundary of Clay County being in Section 32, Township 3 South, Range 24 East for a point of beginning; thence east along the northern boundary of Clay County to the center line of Branan Field Road; thence south along the center line of Branan Field Road to the northeast corner of Section 18, Township 4 South, Range 25 East; thence west along the north section line of Section 18, Township 4 South, Range 25 East to the northwest corner of Section 18, Township 4 South, Range 25 East; thence south along the section line of Section 18, Township 4 South, Range 25 East to the southeast corner of Section 13, Township 4 South, Range 24 East; thence east along the south section line of Section 13, Township 4 South, Range 24 East to the southwest corner of Section 13, Township 4 South, Range 24 East to the southwest corner of Section 13, Township 4 South, Range 24 East; thence westerly along the section line to the center line of Yellow Water Creek; thence north along the center line of Yellow Water Creek to the point of beginning.

PART B: (6th grade structure) Begin at the center line of Branan Field Road and northern boundary of Clay County tracking east along the northern Clay County Boundary to the eastern boundary of Section 33, Township 3 South, Range 25 East; thence southerly along the section line to the center line of Double Branch Creek; thence east along the center line of Double Branch Creek to the centerline of Little Black Creek; thence southerly along the center line of Little Black Creek to the center line of the North Prong Double Branch Creek; thence northwesterly along the center line of the North Prong Double Branch Creek to the

intersection with the South Prong Double Branch Creek; thence northwesterly to the center line of Branan Field Road; thence northerly along the center line of Branan Field Road to the northern boundary of Clay County to the point of beginning.

THIS ATTENDANCE ZONE WAS APPROVED BY THE CLAY COUNTY SCHOOL BOARD ON:

ORIGINAL APPROVAL - December 15, 2005

REVISION #1 -

Effective August, 2008

ARGYLE ELEMENTARY SCHOOL

(K-6 GRADE STRUCTURE)

ATTENDANCE ZONE AS FOLLOWS:

Begin at the intersection of the east section line of Section 34, Township 3 South, Range 25 East

and the northern boundary of Clay County for a point of beginning; thence south along the

section line to the center line of Little Black Creek; thence in a southerly direction along the

center line of Little Black Creek to the intersection of Double Branch Creek; thence northwesterly

along the center line of Double Branch Creek to the northern boundary of Section 9, Township 4

South, Range 25 East, thence due north to the northern boundary of Clay County boundary;

thence east along the northern boundary of Clay County to the point of beginning.

THIS ATTENDANCE ZONE WAS APPROVED BY THE CLAY COUNTY SCHOOL BOARD ON:

ORIGINAL APPROVAL - April 17, 2003

REVISION #1 - December 15, 2005

REVISION #2 -

At Bndry AES Rev 2, 10,12,07.doc

24

(K-6 GRADE STRUCTURE)

ATTENDANCE ZONE AS FOLLOWS:

Begin at the intersection of the center line of Black Creek with the center line of County Road 209 (Russell Road); being in Section 9, Township 5 South, Range 25 East, for a point of beginning: thence in a southwesterly direction along the center line of Black Creek to the northwest corner of Section 6, Township 5 South, Range 25 East; thence south to the northwest corner of Section 20, Township 5 South, Range 25 East; thence east to a point just west of Aldersgate Street being in Section 38, Township 5 South, Range 25 East; thence south to a point 200' north of County Road 218 being in Section 29, Township 5 South, Range 25 East; thence southeasterly parallel and 200' north of County Road 218 to the intersection with County Road 739 (Henley Road); thence north along the centerline of County Road 739 (Henley Road) just north of Citation Drive (this line being a line that separates Meadow Lake and Asbury Downs Subdivisions) being in Section 28, Township 5 South, Range 25 East; thence in an easterly direction to the intersection with the eastern border of Section 28, Township 5 South, Range 25 East; thence southerly along the section line to the southeast corner of Section 28, Township 5 South, Range 25 East; thence east on the section line to the southeast corner of Section 26, Range 25 East, Township 5 South; thence in a north, northeasterly direction to the point of intersection with County Road 739A (Sandridge Road) and County Road 209; thence north along the center line of County Road 209 to the point of intersection with the center line of Black Creek, the point of beginning.

THIS ATTENDANCE ZONE WAS APPROVED BY THE CLAY COUNTY SCHOOL BOARD ON:
ORIGINAL APPROVAL - April 10, 1986

REVISION #1 - August 2, 1988

REVISION #2 - November 19, 1991

REVISION #3 - June 15, 1993

REVISION #4 - February 15, 2001

REVISION #5 - November 21, 2006

REVISION #6 -

MIDDLEBURG ELEMENTARY SCHOOL

(K-6 GRADE STRUCTURE)

ATTENDANCE ZONE AS FOLLOWS:

Begin at a point where the center line of Grog Branch intersects with County Road 220, being in Section 6, Township 5 South, Range 25 East, for a point of beginning: thence West along the center line of County Road 220 to the center line of State Road 21 (Blanding Boulevard); thence continue West along the centerline of County Road 220 to the center line of Long Bay Road; thence North along the center line of Long Bay Road to the intersection of the north section line of Section 1, Township 4 South, Range 24 East; thence West along the Section line to the center line of the North Fork of Black Creek; thence along the center line of the North Fork of Black Creek in a Northwesterly direction to a point on the West boundary of Section 34, Township 4 South, Range 24 East; thence south on the section line to the Northeast corner of Section 4; Township 5 South, Range 24 East; thence Southwest along a diagonal line through the Southwest corner of Section 4. Township 5 South, Range 24 East; to the end of Johns Cemetery Road; thence along the center line of Johns Cemetery Road in a easterly direction to the center line of Dolphin Avenue north; thence South along the center line of Dolphin Avenue to the center line of Peppergrass Street; thence West along the center line of Peppergrass Street to the center line of Masters Road; thence South along the center line of Masters Road to a point of intersection with the center line of Alligator Boulevard; thence west along the center line of Alligator Boulevard to a point of intersection with the Eastern section line of Section 30. Township 5 South, Range 24 East, said point of intersection also being the east boundary of Camp Blanding; Thence South along the East boundary of Camp Blanding to a point of intersection with the center line of County Road 215; thence in a Southwesterly direction

along the center line of County Road 215 to a point of intersection with the South section line of Section 1, Township 6 South, Range 23 East; thence west along the section line to the Bradford/Clay County Border; thence south along the Bradford/Clay County Border to the southern point of Section 30, Township 6 South, Range 23 East; thence east along the section line to the southeast corner of Section 26, Township 6 South, Range 23 East; thence north along the section line to the center line of State Road 16; thence east along the center line of State Road 16 to the intersection of State Road 21; thence south along State Road 21 to the southern boundary of Section 22, Township 6 South, Range 24 East; thence east to Greens Creek; thence northerly along the center line of Greens Creek to the intersection of South Fork Black Creek; thence in a general Northern direction along the center line of the South Fork of Black Creek to a point where the center line of the South Fork of Black Creek joins the center line of Black Creek; thence Easterly along the centerline of Black Creek to a point of intersection with the center line of Grog Branch: thence in a northerly direction along the center line of Grog Branch to a point of intersection with the center line of County Road 220, the point of beginning.

THIS ATTENDANCE ZONE WAS APPROVED BY THE CLAY COUNTY SCHOOL BOARD ON:

ORIGINAL APPROVAL - July 12, 1983

REVISION #1 - January 12, 1984

REVISION #2 - April 10, 1986

REVISION #3 - February 16, 1989

REVISION #4 - June 15, 1993

REVISION #5 - February 15, 2001

REVISION #6 -

At Bndry MBE Rev 6 12,20,07.doc

Effective August, 2008

CHARLES E BENNETT ELEMENTARY SCHOOL (PK-6 GRADE STRUCTURE)

ATTENDANCE ZONE AS FOLLOWS:

Begin at the most southeasterly point of Clay County for a point of beginning: thence west on the southern Clay County Boundary to a point described as the southwest corner of Section 7, Township 8 South, Range 25 East; thence north on the section line to the northeast corner of Section 25, Township 6 South, Range 24 East; thence east on the section line to the center line of Saunders Road; thence north along the center line of Saunders Road to the center line of State Road 16; thence continue North to the center line of Little Dairy Road; thence North along the center line of Little Dairy Road to the south section line of Section 3, Township 6 South, Range 25 East; thence East on the south section line to the southeast corner of Section 3, Township 6 South, Range 25 East; thence north on the section line to the northeast corner of Section 34, Township 5 South, Range 25 East; thence east along the section line to the southeast corner of Section 26, Township 5 South, Range 25 East; thence northeast in a diagonal line to the intersection of County Road 739A (Sandridge Road)and County Road 209; thence southeast along the center line of County Road 209 to a point just south of County Road 209B this point being 200' south of County Road 209B; thence northeast in a diagonal line to Black Creek; thence southeast along the center line of Black Creek to the intersection of Peters Creek; thence southerly along the center line Peters Creek to the center line of the CSX Transportation Railroad tracks; thence southeasterly along the center line of the CSX Transportation Railroad tracks to a point of intersection with the centerline of County Road 209: thence west to the intersection of County Road 209 and County Road 315B; thence south along the center line of County Road 315B to a point of intersection with the center line of County Road 315, thence west along the center line of County Road 315 to a 90° turn, thence south along the center line of County Road 315 to a point of intersection with the center line of Perry Road, thence east along the center line of Perry Road to the most eastern corner of Perry Road, thence southeast on a line projected from this corner, 500 feet south and parallel to Colonial Drive to a point of intersection with the center line of Governors Creek, thence in a northeastern direction along the center line of Governors Creek to a point of intersection with the center line of State Road 17, thence east on a line projected from this intersection to the eastern Clay County boundary; thence in a general southern direction along the eastern Clay County boundary to the most southeast point of Clay County, being also the point of beginning.

THIS ATTENDANCE ZONE WAS APPROVED BY THE CLAY COUNTY SCHOOL BOARD ON:

ORIGINAL APPROVAL - July 12, 1983

REVISION #1 - July 12, 1984

REVISION #2 - April 10, 1986

REVISION #3 - May 14, 1987

REVISION #4 - November 19, 1991

REVISION #5 - June 15, 1993

REVISION #6 - December 14, 1995

REVISION #7 - February 17, 2000

TECHNICAL EDIT - November 19, 2002

REVISION #8 -

At Bndry CEB Rev 8 12,20,07.doc

RIDEOUT ELEMENTARY SCHOOL

(K - 6 GRADE STRUCTURE)

ATTENDANCE BOUNDARY AS FOLLOWS:

PART A. Begin at the intersection of the center line of County Road 220 and the center line of Grog Branch Creek being in Section 6, Township 5 South, Range 25 East, for a point of beginning: Thence east along the center line of County Road 220 to the point of intersection with the center line of Little Black Creek; thence south along the center line of Little Black Creek to the point of intersection with the center line of Black Creek; thence southeast along the center line of Black Creek to a point just south of County Road 209B; this point being 200' south of County Road 209B; thence on a line generally in a southwesterly direction parallel and being 200' south of County Road 209B to a point of intersection with the center line of County Road 209; thence north along the centerline of County Road 209 to the point of intersection with the center line of Black Creek; thence southwest along the center line of Black Creek to a point of intersection with the center line of Grog Branch; thence north along the center line of Grog Branch to the point of intersection with the center line of County Road 220, the point of beginning.

PART B. Begin at the intersection of the center line of State Road 21 (Blanding Boulevard) and the center line Little Black Creek being in Section 28, Township 4 South, Range 25 East, for a point of beginning: Thence north along the center line of State Road 21 (Blanding Boulevard) to the point of intersection with County Road 220B (Knight Boxx Road); thence south along the center line of County Road 220B to the point of intersection with the center line of County Road 220; thence west along center line of County Road 220

to point of intersection with the center line of Little Black Creek; thence north along the center line of Little Black Creek to the point of intersection with the center line of State Road 21 (Blanding Boulevard), the point of beginning.

THIS ATTENDANCE ZONE WAS APPROVED BY THE CLAY COUNTY SCHOOL BOARD ON:

Original Approval - February 15, 2001

REVISION #1 – November 21, 2006

REVISION #2 -

At Bndry ROE Rev 2 12,20,07.doc

THUNDERBOLT ELEMENTARY (PK - 6 GRADE STRUCTURE)

ATTENDANCE ZONE AS FOLLOWS:

Begin at the intersection of the center line of State Road 17 with the center line of Black Creek for a Point of Beginning, this point being in Township 5 South, Range 26 East: Thence from the Point of Beginning north along the center line of State Road 17 to the intersection of the center line of County Road 220 (Doctors Inlet Road); thence west along the center line of County Road 220 (Doctors Inlet Road) to a point of intersection with the center line of the Swimming Pen Creek; thence in a general southern direction along the center line of Swimming Pen Creek to the intersection of Black Creek; thence in a general southern direction along the center line of Black Creek to a point of intersection with the center line of Peters Creek; thence along the center line of Peters Creek to the center line of the CSX Transportation Railroad tracks; thence southerly along the center line of the CSX Transportation Railroad tracks to a point of intersection with the center line of County Road 209 (Russell Road), thence in a general southeastern direction along the center line of County Road 209 (Russell Road) to a point of intersection with the center line of County Road 315B, thence south along the center line of County Road 315B to a point of intersection with the center line of County Road 315, thence west along the center line of County Road 315 to a 90° turn, thence south along the center line of County Road 315 to a point of intersection with the center line of Perry Road, thence east along the center line of Perry Road to the most eastern corner of Perry Road, thence southeast on a line projected

from this corner, 500 feet south and parallel to Colonial Drive to a point of intersection with the center line of Governors Creek, thence in an eastern direction along the center line of Governors Creek to a point of intersection with the center line of State Road 17, thence north along the center line of State Road 17 to a point of intersection with the center line of Black Creek, said point also being the Point of Beginning.

THIS ATTENDANCE ZONE WAS APPROVED BY THE CLAY COUNTY SCHOOL BOARD ON:

ORIGINAL APPROVAL - February 17, 2000

REVISION #1 - April 17, 2003

REVISION #2 -

At Bndry TBE Rev 2 12,20,07.doc

ADVERTISEMENTS

Advertisements were submitted to run in the newspapers as follows:

Clay Today:

December 27, 2007

January 3, 2008 January 10, 2008

MyClaySun:

December 29, 2007

January 5, 2008 January 12, 2008

Letters to Parents:

December 21, 2007

Letter to Board of Realtors:

December 21, 2007

ce on Petitioner or immediately fte. If you fail to do so, a default be entered against you for the relief anded in the petition.

es of all court documents in this case, ting orders, are available at the Clerk

Circuit Court's Office. You may rethese documents upon request.

must keep the Clerk of the Circuit i's office notified of your current adia. (You may file Notice of Current Adia, Florida Supreme Court Approved by Law Form 12.915.) Future papers in awsult will be mailed to the address on d at the clerk's office.

RNING: Rule 12-285, Florida Family Rules of Procedure, requires certain natice disclosure of documents and ination. Fauilure to comply can result in tions, including dismissal or striking of lings.

d 12-10-07

James B. Jett Clerk of th Circuit Court Tammy Rosenbaum Deputy Clerk

Il No. 007-0618 published December 0070, December 27, 2007, January 08 and January 10, 2007.

INVITATION TO BID 02-08-01

Notice is hereby given that id bids will be received by the Finance artment at City Hall, 321 Walnut Street, in Cove Springs, Florida 32043 until p.m., local time, February 7, 2008, at hime they will be publicly opened and aloud.

The work generally consists of shing all labor, materials and equipnecessary to construct a 16" x 14" water production well with a 60 HP verturbine well pump and approximately LF of 12-inch and 275 LF of 16-inch innecting raw water transmission main rive the Harbor Road Water Treatment ity (Part A). Construction of the well B) will be bid and awarded separately the installation of the raw water transion main and related items. However, ars will have the option of bidding on or or both parts.

The contract documents may examined at the following locations: of Green Cove Springs Public Works, Gum St, Green Cove Springs, FL 13 and Mittauer & Associates, Inc., sulting Engineers, 580-1 Wells Road, ige Park, Florida 32073, (904) 278-1. Copies of the contract documents be obtained at the offices of Mittauer & ciates, Inc., (904) 278-0030 upon payt of a non-refundable charge of \$125 ach set. Only complete sets of plans specifications will be distributed.

Bids will be opened at 2:00 local time, or as soon thereafter as

possible on February 7, 2008, in the City Council Chambers, 321 Walnut Street, Green Cove Springs, Florida 32043. The opened bids will be read aloud, examined for conformance to the specifications, tabulated, and one copy preserved in the custody of the Owner. A total of 3 copies, one being the original, shall be included in each sealed envelope. The Owner reserves the right to waive technical errors and informalities and to reject any or all bids.

Bids will not be valid unless received by the Bid deadline and in separate sealed envelopes marked "City of Green" Cove Springs, SRF Harbor Road Well No. 2 - Part A, Sealed Bid, BID NO. 02-08-01," and "City of Green Cove Springs, SRF Harbor Road Well No. 2 - Part B, Sealed Bid, BID No. 02-08-01," so as to guard against opening prior to the time set therefore. The City is not responsible for the U.S. Mail or private couriers in regards to mail being delivered by the specified time. The City will not accept bids transmitted by facsimile copy or other electronic means. Bids received after the scheduled Bid Submittal rejected. will be

Questions should be directed to the office of Mittauer & Associates, Inc., Consulting Engineers, 580-1 Wells Road, Orange Park, Florida 32073, (904) 278-0030.

Bids require a five (5%) percent Bid Bond and may not be withdrawn after the scheduled opening time for a period of sixty (60) days.

Jean Clark, Finance Department
Don Bowles, City Manager
THE CITY OF GREEN COVE SPRINGS IS
AN EQUAL OPPORTUNITY EMPLOYER.
Legal No. 008-0006 published January
3, 2008 in Clay County's Clay Today
newspaper.

LEGAL NOTICE

ON JANUARY 09, 2008 AT 7:00 AM; THE FOLLOWING VEHICLES WILL BE SOLD AT PUBLIC AUCTION FOR TOWING AND STORAGE COST. VEHICLES ARE LOCATED AT 3052 JOE JOHNS RD., MIDDLEBURG, FL: 1C3EU4530SF580830 1995 CHRYS WVWGC0166HW927165 1987 w Legal No. 008-0003 published on January 3, 2008 in Clay County's Clay Today newspaper.

NOTICE OF PUBLIC HEARINGS CON-CERNING TRANSMITTAL OF PRO-POSED AMENDMENTS TO THE TOWN OF ORANGE PARK 2010 COMPREHEN-SIVE PLAN

THE PUBLIC IS HEREBY NOTI FIED that the Planning and Zoning Board of the Town of Orange Park, Florida, will hold a public hearing on Thursday January 10, 2008, at 7:00PM, or as soon thereafter as can be heard, in the Town Council

REQUEST FOR BIDS

OTICE IS HEREBY GIVEN that Clay County S.H.I.P. Program will receive aled bids until <u>4:00 P.M., February 4, 2008</u>, at the Purchasing Departant, 4th Floor, Clay County Administration Building, 477 Houston Street, een Cove Springs, Florida 32043, for the following:

D #07/08-11: Renovation Project #104

Renovation of Residence located at:

Chambers, Town Hall, 2042 Park Avenue, Orange Park, Florida to consider, for recommendation to the Town Council, PROPOSED AMENDMENTS TO THE TOWN OF ORANGE PARK 2010 COMPREHENSIVE PLAN INCLUDING THE ADDITION OF THE PUBLIC SCHOOL FACILITIES ELEMENT GOALS, OBJECTIVES AND POLICIES; REVISIONS TO THE CAPITAL IMPROVEMENTS ELEMENT GOALS, OBJECTIVES AND POLICIES; AND REVISIONS TO THE INTERGOVERNMENTAL COORDINATION ELEMENT GOALS, OBJECTIVES AND POLICIES.

THE PUBLIC IS HEREBY NOTI FIED that amendments approved by the Planning and Zoning Board will be forwarded to the Town Council of the Town of Orange Park, Florida for their review and transmittal to the Florida Department of Community Affairs at a public hearing on Tuesday January 15, 2008, at 7:30PM, or as soon thereafter as can be heard, in the Town Council Chambers, Town Hall

Drafts of the proposed amendments are available for your review at the General Services Department, Town Hall, 2042 Park Ávenue, Orange Park, Florida, 32073. The General Services Department is open for business between the hours of 8:00AM. and 5:00PM, Monday through Friday. Written comments on this proposed amendment may be mailed to the attention of Gloria Neely, General Services Department Director, at the above address or emailed to info@townoforangepark.com.

Interested parties may appear at the meeting and be heard with respect to the proposed amendments.

Pursuant to Section 286.0105, Florida Statutes, a person deciding to appeal any decision made by the Board or Council with respect to any matter considered at the meeting or at any subsequent meeting to which the Board or Council has continued its deliberations is advised that such person will need a record of all proceedings and may need to ensure that a verbatim record of all proceedings is made, which must include the testimony and evidence upon which the appeal is to be

In accordance with the Americans with Disabilities Act, any person needing a special accommodation to participate in this matter should contact the General Services Department by mall at Town Hall, 2042 Park Avenue, Orange Park, Florida, 32073, or by telephone at (904) 264-2635 no later than three (3) days prior to the hearing or proceeding for which this notice has been given. Hearing impaired persons can access the foregoing telephone num-

ber by contacting the Florida Relay Service at 1-800-955-8770 (Voice), or 1-800-955-8771 (TDD).

Legal No. 008-0004 published January 3, 2008 in Clay County's Clay Today newspaper.

RECOMMENDED ATTENDANCE BOUNDARY ADVERTISEMENT

NEW ATTENDANCE BOUNDA-RIES FOR OAKLEAF VILLAGE ELEMEN-TARY AND SHADOWLAWN ELEMENTA-RY SCHOOLS AND

ATTENDANCE BOUNDARY
REVISIONS TO OAKLEAF SCHOOL,
ARYGLE ELEMENTARY, LAKE ASBURY
ELEMENTARY, MIDDLEBURG ELEMENTARY, CHARLES E. BENNETT ELEMENTARY, RIDEOUT ELEMENTARY AND
THUNDERBOLT ELEMENTARY

The School Board of Clay County is considering establishing new attendance boundaries for OakLeaf Village Elementary and Shadowlawn Elementary scheduled to open August, 2008, and attendance boundary revisions or modifications to OakLeaf School, Argyle Elementary, Lake Asbury Elementary, Middleburg Elementary, Charles E. Bennett Elementary, RideOut Elementary and Thunderbolt Elementary to be effective at the start of school year 2008/09. A public hearing will be scheduled on this topic on January 17, 2008 at 7:00 p.m. in the Teacher In-Service Center at Fleming Island High School, 2233 Village Square Parkway, Orange Park, Florida.

For additional information, please contact James Connell, Facility Planning and Construction, 284-6517 or 272-8100, ext 6517.

Legal No. 007-0621 published December 27, 2007, January 3, 2008 and January 10, 2008 in Clay County's Clay Today newspaper.

HAVE YOU BEEN INSTRUCTED TO RUN A LEGAL NOTICE IN THE PAPER?

Let me simplify things for you.

Call or fax Kelly Rosette
anytime. I'm here to help.

Free estimate. I will provide
you with an affidavit (proof of
publication) included in price
after the process is completed.

Phone: (904) 264-3200 Ext. 130 Fax: (904) 264-3285



\$ 25,000

Keystone Area Residents

The Clay County Property Appraiser's Office will be accepting 2008 Homestead Applications at 275 South

Continued from 3

"We're just looking for consistency here. For fair and equal treatment throughout an officer's career. Not actions taken on a political whim."

Gary Evans Staff representative, Fraternal Order of Police

Evans said.

Beseler argued that it is unlawful to fire anyone for political reasons and that just cause, a violation of some

kind, is necessary to fire an officer.

"If that were the case, I could have gotten rid of a lot of people that didn't support me but I kept them all. That's not lawful," he said.

Beseler said in 14 years, Clay County sheriffs have never disagreed or overridden the board's ruling. During his tenure, he's had one appeal and the board upheld his decision.

The magistrate, Stanley Sergent, in his report ruled in favor of the existing policy and said the FOP presented no evidence to show the existing policy is flawed, biased, ineffectual or unfair.

Sergent's arbitration fee was \$9,000, split between the FOP and the sheriff's office.

Beseler said he's agreeable to everything and is ready to sign a contract.

The ball is back in the FOP's court now," he said.


LEGAL NOTICE **PUBLIC MEETING OF** THE CLAY COUNTY CANVASSING BOARD JANUARY 29, 2008 PRESIDENTIAL PREFERENCE PRIMARY ELECTION

LOGIC AND ACCURACY TESTING

The Clay County Canvassing Board will convene at the office of the Supervisor of Elections, 1417-1 S. Orange Green Cave Spring, Florida, at 9:00 am on January 11, 2008. The Board is convening to conduct the Log Accuracy test for Early Voting, Elections Day and Absentee Ballots. The Board is convening to conduct the Logi

In accordance with the Sunshine Law of Florida, this meeting is open to the public.

Note: Section 286.01105, Florida Statutes, states that if a person decides to appeal any decision by the board, as or commission with respect to any matter considered at a meeting or hearing, he or she will need a record proceedings, and that, for such purposes, he or she may need to ensure that a verbatim record of the proceedingde, which record includes the testimony and evidence upon which the appeal is to be based.



Early Voting Starts Monday January 14, 2008 Any registered voter in Clay County can vote at a of the 5 Early Voting sites!

NOTICE OF APPEAL TO CLAY COUNTY **BOARD OF ADJUSTMENT** CONCERNING INTERPRETATION OF THE LAND **DEVELOPMENT REGULATIONS**

NOTICE IS HEREBY GIVEN that the Clay County Board of Adjustment will hold a public hearing an Tuesday, January 15, 2008, at 7:00 p.m., in the County Commission Room, 4th Floor, Clay County Administration Building, 477 Houston Street, Green Cove Springs, Florida, for the purpose of an appeal to the Board of Adjustment by Fleming Island Commerce, LLC a Florida limited liability company, as a person aggrieved under Section 30 (12) of the Clay County Ordinance Code by the written Interpretation/decision of the Planning Director, dated October 18, 2007, finding that mini-storage facilities are not a permitted use in the BP zoning district.

If a person decides to appeal any decision made by the Board, Agency or Commission with respect to any matter considered at such meeting or hearing, he will need a record of the proceedings, and for such purpose he may need to ensure that a verbatim record of the proceedings is made, which record includes the testimony and evidence upon which the appeal is to be

In accordance with the Americans With Disabilities Act, any person needing a special accommodation to participate in this matter should contact the Clay County ADA Coordinator by mall at Post Office 1366, Green Cove Springs, Florida 32043, or by telephone of number (904)278-4719, no later than seven (7) days prior to the hearing or proceedings for which this notice has been given. Hearing impaired persons can access the foregoing telephone number by contacting the Florida Relay Service at 1-800-955-8770 (Voice), or 1-800-955-8771 (TDD).

All interested persons are invited to attend.

Clay County Board of Adjustment By: <u>Keith Hadden</u> <u>Chairman</u>

NEW ATTENDANCE BOUNDARIES FOR OAKLEAF VILLAGE ELEMENTARY AND SHADOWLAWN ELEMENTARY SCHOOLS AND ATTENDANCE BOUNDARY REVISIONS TO OAKLEAF SCHOOL, ARGYLE ELEMENTARY, LAKE ASBURY ELEMENTARY, MIDDLEBURG ELEMENTARY, CHARLES E. BENNETT ELEMENTARY, RIDEOUT ELEMENTARY AND THUNDERBOLT ELEMENTARY

The School Board of Clay Country is considering establishing new attendance boundaries for OakLeaf Village Elementary Shadowlawn Elementary scheduled to open August, 2008, Shadowlawn attendance boundary revisions or modifications to OakLeaf School, Argyle Elementary, Lake Asbury Elementary, Middleburg Elementary, Charles E. Bennett Elementary, RideOut Elementary and Thunderbolt Elementary to be effective at the start of school year 2008/09. A public hearing will be scheduled on this topic on January 17, 2008 at 7:00 p.m. in the Teacher In-Service Center at Fleming Island High School, 2233 Village Square Parkway, Orange Park, Florida.

For additional information, please contact James Connell, Facility Planning and Construction, 284-8517 or 272-8100, ext 6517.

Elections Main Office

1417-1 S. Orange Ave. Green Cove Springs, FL 32043

Fleming Island Library 1895 Town Center Blvd. Orange Park, FL 32003

Tax Collector's Branch Offices 3245 Bear Run Blvd. Middleburg, FL 32068

1518 Park Ave. Orange Park, FL 32073

275 S. Lawrence Blvd. Keystone Heights, FL 32656 All Early Voting Sites are open

8:30 a.m. to 4:30 p.m

Monday—Saturday

Barbara A. Kirkman 1417-1 S. Orange Ave. Green Cove Springs, FL 32043 (904) 269-6350 or (904) 284-6350 www.ClayElections.com



David L. Owens Superintendent of Schools

SCHOOL DISTRICT OF CLAY COUNTY

DIVISION OF SUPPORT SERVICES 925 West Center Street **Green Cove Springs, Florida 32043** Telephones: 904/284-6500 (GCS) 904/272-8100 (OP) 1-888-663-2529 (KH) FAX 904/284-6566 TDD 904/284-6584

BOARD MEMBERS:

Carol Vallencourt District 1 Carol Studdard District 2 Charles Van Zant, Jr. District 3 Wayne Bolla District 4 Lisa Graham District 5

December 21, 2007

To the parent/guardian of: JACOB FERRAND 3506 Russell Road Green Cove Springs, FL 32043

PROPOSED SCHOOL ATTENDANCE BOUNDARY CHANGES RE:

Dear Parent(s)/Guardian(s):

The purpose of this letter is to inform you of proposed changes to school attendance boundaries in your area. Clay County's population is growing at a high rate which necessitates new schools to serve the increasing number of students. Redistricting has to occur to balance the number of students between the existing schools and the newly The School Board is considering the attendance boundary constructed schools. recommendations for OakLeaf Village Elementary and Shadowlawn Elementary Schools and revisions to OakLeaf School, Argyle Elementary, Lake Asbury Elementary, Middleburg Elementary, Charles E. Bennett Elementary, RideOut Elementary and Thunderbolt Elementary Schools' attendance boundaries. The recommendation will become effective for school year 2008/2009. Please refer to the attached map. There is more detailed information on the School District's web site at www.clay.k12.fl.us.

The School Board will conduct a public hearing on this proposed redistricting at the January 17, 2008 School Board Meeting held at Fleming Island High School, at 7:00 p.m.

If you have a specific issue or need clarification about the attendance boundary, you may also contact Jim Connell, Director, Facility Planning and Construction at 284-6517.

Sincerely,

lames A. Connell

Director, Facility Planning and Construction

Attachment



David L. Owens Superintendent of Schools

SCHOOL DISTRICT OF CLAY COUNTY

DIVISION OF SUPPORT SERVICES
925 West Center Street
Green Cove Springs, Florida 32043
Telephones:
904/284-6500 (GCS) 904/272-8100 (OP)
1-888-663-2529 (KH)
FAX 904/284-6566 TDD 904/284-6584

BOARD MEMBERS:

Carol Vallencourt
District 1
Carol Studdard
District 2
Charles Van Zant, Jr.
District 3
Wayne Bolla
District 4
Lisa Graham
District 5

December 21, 2007

Glenn East, CEO Northeast Florida Association of Realtors 7801 Deercreek Club Road Jacksonville, FL 32256

RE: PROPOSED SCHOOL ATTENDANCE BOUNDARY CHANGES

Dear Mr. East:

The Superintendent of Schools, Mr. David Owens, is recommending the attached attendance boundaries for OakLeaf Village Elementary and Shadowlawn Elementary and revisions to OakLeaf School, Argyle Elementary, Lake Asbury Elementary, Middleburg Elementary, Charles E. Bennett Elementary, RideOut Elementary and Thunderbolt Elementary Schools' attendance boundaries, effective August 2008. This plan considers many issues including, but not limited to, neighborhood concepts, transportation, long range enrollment, existing school capacities and growth trends, and student distribution.

The timeline for this is as follows:

January 17, 2008

School Board Public Hearing

School Board Discussion and Approval

August 2008

Attendance Boundaries effective

The Public Hearing is scheduled for January 17, 2008 at the Teacher In-Service Center at Fleming Island High School, 2233 Village Square Parkway, Orange Park, Florida. If you would like further information on these attendance boundaries, I may be reached at 284-6517 or by email at jconnell@mail.clay.k12.fl.us, or Mike Elliott, Assistant Superintendent of Support Services, 284-6518.

Respectfully,

James A. Connell

Director, Facility Planning and Construction

onna Micham for